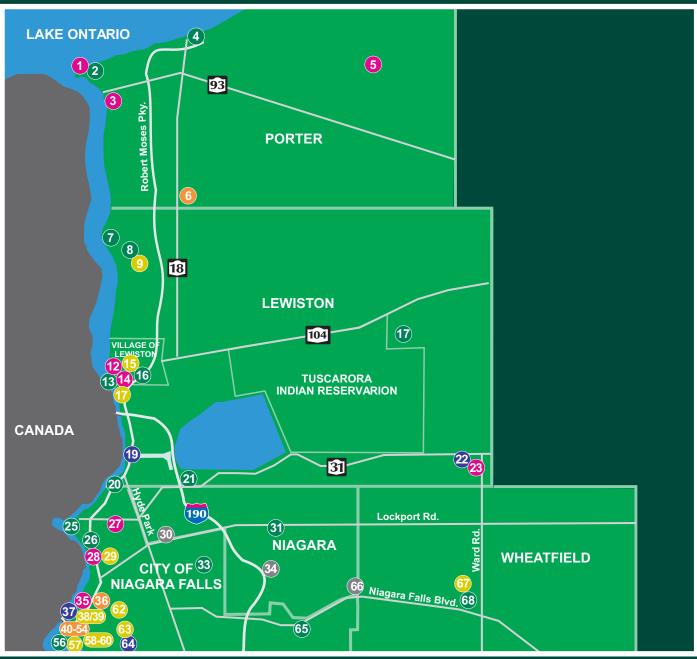
Lower River



THE LANDSCAPE

Bonds Lake Nature Ctr./Park 17
DeVeaux Woods State Park 26
Devils Hole State Park
Fort Niagara State Park
Four Mile Creek State Park 4
Hennepin Park
Hyde Park
Joseph P. Davis State Park 7
Lewiston Landing
Waterfront Park
Niagara Falls State Park
Oppenheim Park
Pletcher Road Park
Reservoir State Park
Town of Niagara Veterans
Memorial Park
Whirlpool State Park

Niagara Gorge Trail (See Trail Map) **Shoreline Trail Lower River** Segment (See Trail Map)

STORIES OF WAR, PEACE AND FREEDOM

Customhouse

(Underground.Railroad) 2 Freedom Crossing Niagara 12 Niagara Science Museum. 27 Old Fort Niagara Park Place Historic District . . . 3 Porter Hist. Society & Museum (3) Ransomville Hist. Museum Sanborn Hist. Society Museum. 23



THE WEALTH OF A REGION

Adams Power Plant
Transformer House
Niagara Power Project
Power Vista
Sanborn-Lewiston Farm
Museum
Schoellkopf Power Station
(Ruins)
ENTERPRISE IN THE ARTS

ENTERPRISE IN THE ARTS
Architecture
Customhouse
Whitney Mansion
Niagara Reservation State Park 57

THE BOUNTY OF NATURE Niagara Wine Trail (See Trail Map)

TRANSPORTATION SERVICES AMTRAK......30


Niagara Falls Intl. Airport 66



VISITORS CENTERS/ FAMILY INTEREST/ RECREATION

Lady Fatima Shrine 6
Niagara Falls Attractions
Aquarium of Niagara 40
Cave of the Winds
Daredevil Museum 42
Festival Theater 43
Goat Island
Great Lakes Garden 45
Maid of the Mist Boat Tour . 46
Niagara Gorge Discovery
Center
Niagara Scenic Trolley 48
Niagara USA Official
Visitors Center
Observation Tower
Orin Lehman Visitor Center &
Niagara Adventure Theatre 51
Passport Voyages of
Discovery
Three Sisters Island 53
Thrill Ride Niagara
Niagara Falls Public Library
- Magara Falls Fublic Library 36





Upper River








THE LANDSCAPE

Parks

Beaver Island State Park
Bicentennial Park
Buckhorn Island State Park (
Clinton Park
Eastern Park
East Niagara Park
Ellicott Creek Park
Fisherman's Park
Gateway Harbor Park
Gratwick Riverside Park
Griffon Park
Isle View Park
Jayne Park
LaSalle Waterfront Park
Mario Park
Niawanda Park
Nike Base Park
Sweeney Park
U'Ren Park
Veteran's Park
Veterans Memorial Park
Trails (See Trail Map)

Blueway Trail Erie Canal Trail Two Mile Greenway Trail **Shoreline Trail Upper River** Segment



STORIES OF WAR, PEACE AND FREEDOM

	Fort Schlosser Site 1
)	Historical Society of the
)	Tonawandas
	North Tonawanda History
	Museum
3	U.S. Navy Seebee & Marine
	Corps Veterans Memorial 16
	

THE WEALTH OF A REGION

Herschell Carrousel Factory	
Museum	27
Railroad Museum of the Niagara	a
Frontier	28



ENTERPRISE IN THE ARTS


Architecture Carnegie Library 23 **Visual & Performing Arts**

Herschell Carrousel Factory
Museum
Railroad Museum of the Niagara
Frontier

THE BOUNTY OF NATURE



Niagara Climbing Center 22



Carnegie Art Center24 Ghostlight Theatre

VISITORS CENTERS/ FAMILY INTEREST/ RECREATION

Fisherman's Landing 35

The Headwaters





THE LANDSCAPE

Parks
Aqua Lane Park
Black Rock Canal Park 3
Broderick Park
Buffalo River Fest Park
Cazenovia Park*
Delaware Park*
Erie Basin Marina & Gardents . 65
Front Park*
Gallagher Beach 90
LaSalle Park
Martin Luther King Jr. Park* 30
Riverside Park*
South Park*
Squaw Island Park8
Tifft Nature Preserve
Tow Path Park
* Olmsted Park System

Trails (See Trail Map)

Industrial Heritage Trail Scajaquada Pathway . Shoreline Trail Headwaters Segment Tifft Street Greenway Connector

STORIES OF WAR, PEACE AND FREEDOM

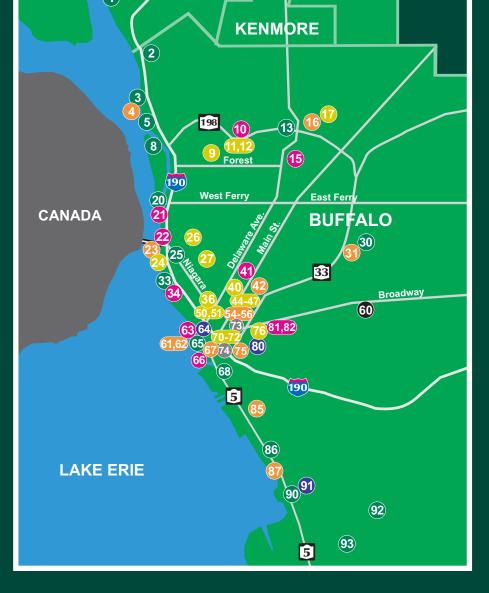


Buffalo Trans	sportation Pierce
Museum	
Canalside	64
Grain Elevat	ors (See Industrial
Heritage 1	rail)
Ship Canal C	commons

Visual & Performing Arts

Albright Knox Art Gallery 12 The Colored Musicians Club . . 76

Frederick Law Olmsted City of Buffalo Park System (See Parks Listing Above)



ENTERPRISE IN THE ARTS

(Current Name in Parentheses)

Buffalo City Hall	VISITO
Buffalo Gas & Light Co. Works. 44	INTER
Buffalo Savings Bank	
(M&T Bank)	Black Ro
Buffalo State Hospital	Diack IX

Buffalo (Richardson Towers) 9 C. M. Miller Livery Stables . . . **Connecticut Street Armory . . .** County Hall Darwin Martin House Frank Lloyd Wright Boathouse 24

Electric Building Guaranty Building (Prudential

YMCA Central Building 51

Burchfield Penny Art Gallery . . Kleinhan's Music Hall Shea's Performing Arts Center 47

Landscape Architecture

THE BOUNTY OF NATURE

Broadway Market............60

ORS CENTERS/ FAMILY

Black Rock Boat Launch
Buffalo & Erie County Public
Library
Buffalo Museum of Science
Buffalo Niagara Visitors Bureau
Buffalo Zoo (
Convention Center (
Edward M. Cotter Fireboat
Erie Basin Marina
Buffalo Harbor Cruises

Chinaman's Lighthouse . . . 62 HSBC Arena Minor League Baseball Stadium

Small Boat Harbor West Side Rowing Club 23

TRANSPORTATION SERVICES

AMTRAK Train Station 74




Acknowledgments:

- Niagara River Greenway Commission
- New York State Office of Parks, Recreation & Historic Preservation
- Stakeholder Groups and the People of Western New York who assisted in the development of the Niagara River Greenway Plan
- Photo Credits: Paul G. Leuchner, NYS OPRHP

www.niagaragreenway.org



Trail Map & Attractions



Welcome to the Niagara River Greenway!

The Niagara River Greenway is a world-class

corridor of places, parks and landscapes that

celebrates and interprets our unique natural,

resources and provides access to and connections

between these important resources while giving

rise to economic opportunities for the region.

cultural, recreational, scenic and heritage


Whether it's stunning vistas or intimate forests, a raging river or lazy streams, dazzling nightlife or the quiet solitude of a walking path, the Niagara River Greenway has something for everyone! A celebration of natural and man-made diversity, the Greenway is a 36-mile long corridor that extends the length of the Niagara River in the counties of Niagara and Erie. Encompassing an area of 237 square miles, it features over 100 miles of shoreline as well as four major cities and several villages.

The Niagara River Greenway features a world-renown waterfall and gorge, rivers, forests, wetlands and an array of wildlife. The Greenway's parklands and trail networks provide easy access to the natural environment and abundant waterfront recreational opportunities.

Greenway resources include passive and active recreation as well as cultural, educational and historical sites. It features a wealth of museums, architectural treasures, industrial heritage sites, forts and battlefields. The Greenway also encompasses the western terminus of the Erie Canal, a Presidential Inaugural site and numerous Underground Railroad venues. There is a vital and active visual and performing arts community. The region's diverse cultural heritage is celebrated though numerous summertime festivals and the bounty of nature evident in its many farmers' markets and viniculture.

A fundamental objective of the Greenway initiative is to steward the integrity and vitality of natural areas through continuing efforts of maintenance, improvement and preservation. It also serves to preserve historical and cultural treasures, revitalize urban areas, expand local economies and collaborate with municipal, state and federal agencies to promote Greenway objectives.









Telling the Story of the Niagara River Greenway

There are many stories in the Niagara River Greenway that reveal its place in history and its connection to the natural and built environment. Although grounded in geography, the Greenway embodies a wealth of resources that contribute to the strength and character of this region. It's stories convey the incredibly diverse cultural, scenic, heritage and recreational assets that serve to both distinguish this region and connect its people together.

The Landscape

The Greenway is a celebration of natural diversity. Forests, open water, wetlands, and fields provide a variety of habitats to support abundant and varied wildlife. It is home to hundreds of acres of parklands, natural areas and recreational facilities including two masterworks by America's first and foremost landscape architect, Frederick Law Olmsted:

- The park system for the City of Buffalo features six major municipal parks connected by tree-lined parkways and traffic circles
- The Niagara Reservation, now Niagara State Park, Is the oldest state park in the nation.

Connecting residents and visitors to the landscape are interconnected trail systems such as the Shoreline Trail that runs parallel to the Niagara River along its entire length.

The Bounty of Nature

One of the great traditions of the Niagara Region has been the excitement generated by the harvest. From June through October, nearly every municipality in the region hosts Farm Markets that bring forth a great bounty of locally grown fruit, vegetables, flowers as well as a variety of handicrafts. Fruit orchards, corn mazes and pumpkin patches attract thousands of visitors each year. The growing prowess of the Niagara viniculture provides another popular venue in the region. Wine connoisseurs make annual visits to the Niagara Wine Trail to sample their favorite vintages.

Enterprise In The Arts

It is often said that a community is defined by its arts. In the Niagara River Greenway, there is a treasure trove of visual and performing arts as well as momentous architecture. From Artpark to the Buffalo Theater District, there are always great performances to be experienced. The visual arts are well represented in the Albright Knox Art Gallery, Burchfield Penny Art Center and many other galleries in the region. The Greenway is also home to hundreds of architectural treasures, many of which acknowledged as National Historic Landmarks. These include works by Frank Lloyd Wright, H.H. Richardson, Louis Sullivan and E.B.Green.

Stories of War, Peace and Freedom

The Niagara River Greenway is steeped in history and its many stories include:


- Pre-Columbian aboriginal communities
- The Age of Exploration
- The Colonial Era and War of 1812
 The Erie Canal
- A strategic focal point for fugitives on the
- Underground Railroad

 A melting pot of cultural immigration
- The phenomenal growth of industry and commerce

The region's multifaceted history is an integral part of the Greenway's identity. There are many opportunities to learn about the peoples who lived here and how they impacted and were influenced by our national and global history.

The Wealth of a Region

Capitalizing on its strategic location on Lake Erie, proximity to Canada, terminus on the Erie Canal and abundant water power, this region witnessed tremendous growth in commerce and industry in the late 19th and early 20th centuries. Shipping, grain processing, steel production, auto and aviation manufacturing and electricity generation all played key roles in the rapid economic development of this region. Many aspects of this development are portrayed in the stories associated with this growth throughout the Greenway. These include chronicles of the individuals who pioneered these industries, the innovations developed and the great labor force that was amassed to make it happen.





Trails In the Niagara River Greenway

We hope you enjoy this Trails Brochure. Our goal is to provide you with a comprehensive listing in map form of the many multi-use trails throughout the Greenway while highlighting the story that makes up the Niagara River Greenway.

